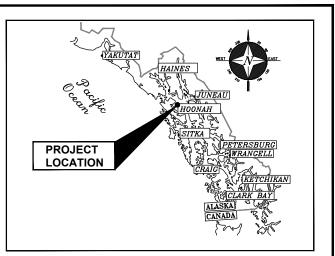


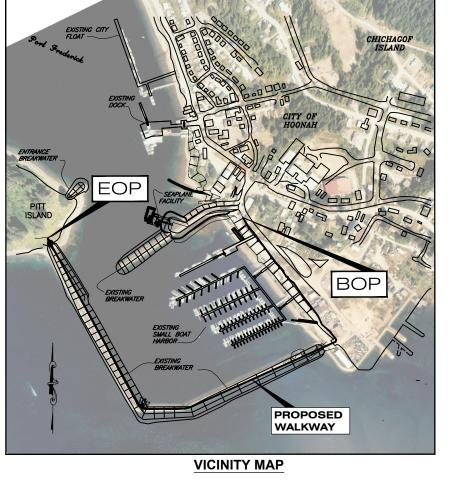
KEY MAP



LOCATION MAP

HOONAH HARBOR WAY PEDESTRIAN IMPROVEMENTS & PITT ISLAND CEMETERY

TOTAL FILL AREA BELOW HTL =	0.1717 Acre
TOTAL FILL VOLUME BELOW HTL(EMBANKMENT + RIPRAP) =	2,019 Cu.Yd.
TOTAL RIPRAP VOLUME BELOW HTL =	754 Cu.Yd.
SEE SHEET 7 FOR TEMPORARY FILL	



SHEET INDEX				
SHEET:	DESCRIPTION			
1	COVER SHEET			
2	OVERALL SITE PLAN			
3	WALKWAY TYPICAL SECTION, EOP TRANSITION			
4	BREAKWATER WIDENING AT BRIDGE ABUTMENT			
5	BREAKWATER WALKWAY WIDENING			
6	PEDESTRIAN BRIDGE			
7	TEMPORARY ACCESS AT BRIDGE ABUTMENT			
8	TEMPORARY ACCESS AT BREAKWATER WIDENING			

TIDAL	DATA
HTL:	+19.3'
MHW:	+13.9'
MLLW:	0.0'
ELW:	-5.0'

WATER BODIES: Port Frederick

PROJECT LOCATION: Township (T) 43 S, Range (R) 61 E, Section (S) 30, USGS Quadrangle Juneau A-5, Copper River Meridian.

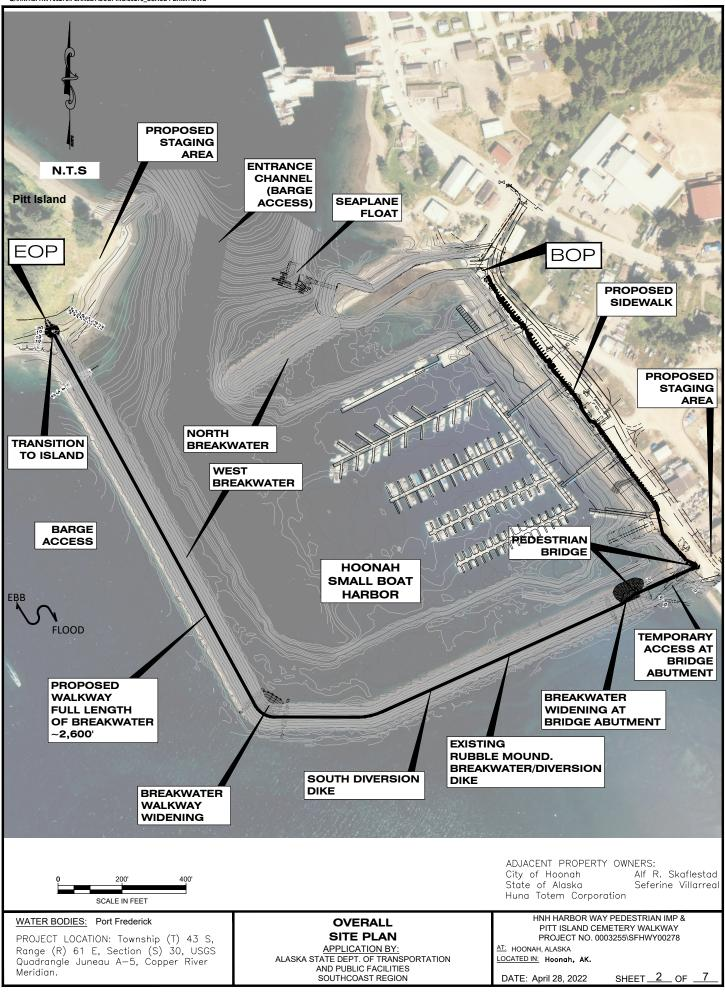
KEY AND REGIONAL MAPS

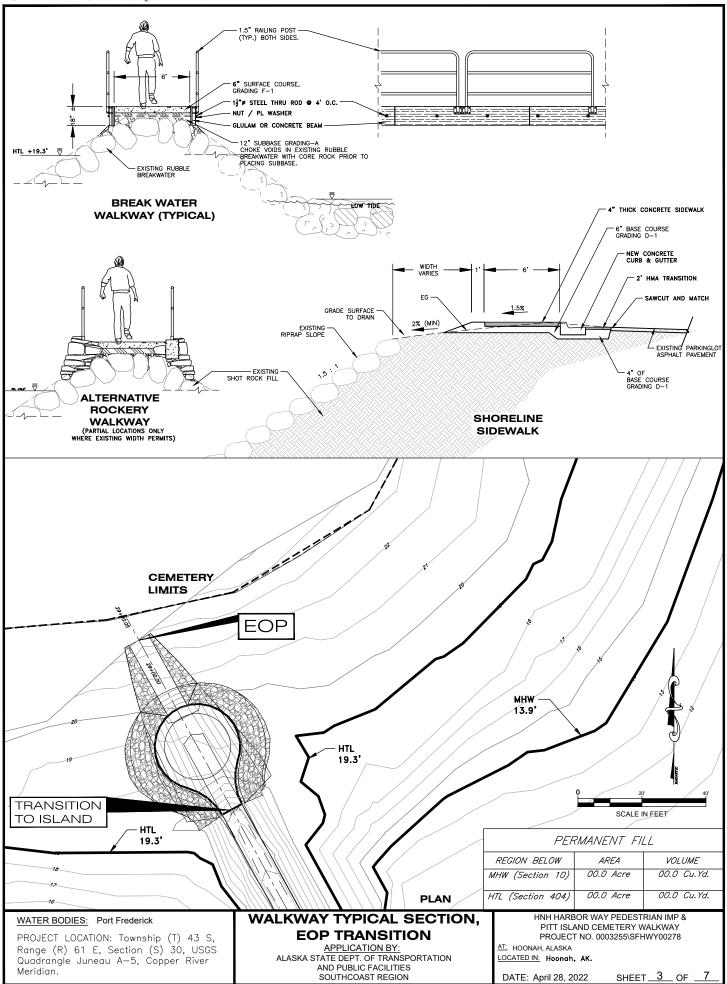
APPLICATION BY: ALASKA STATE DEPT. OF TRANSPORTATION AND PUBLIC FACILITIES SOUTHCOAST REGION HNH HARBOR WAY PEDESTRIAN IMP & PITT ISLAND CEMETERY WALKWAY PROJECT NO. 0003255\SFHWY00278 <u>AT:</u> HOONAH, ALASKA LOCATED IN: Hoonah, AK.

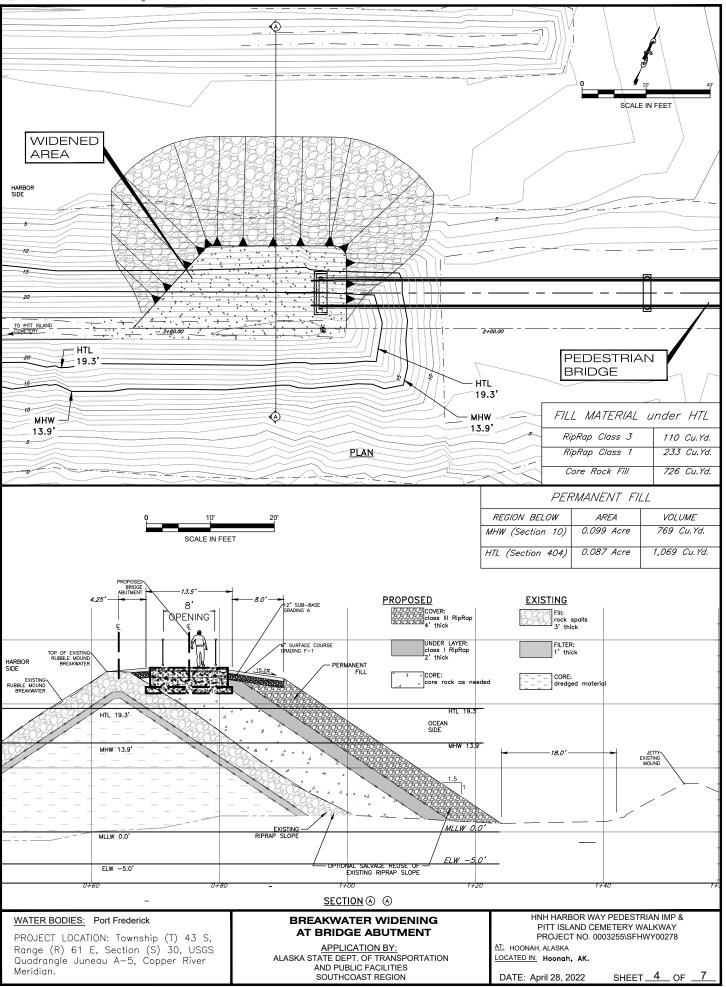
SHEET _____ OF .

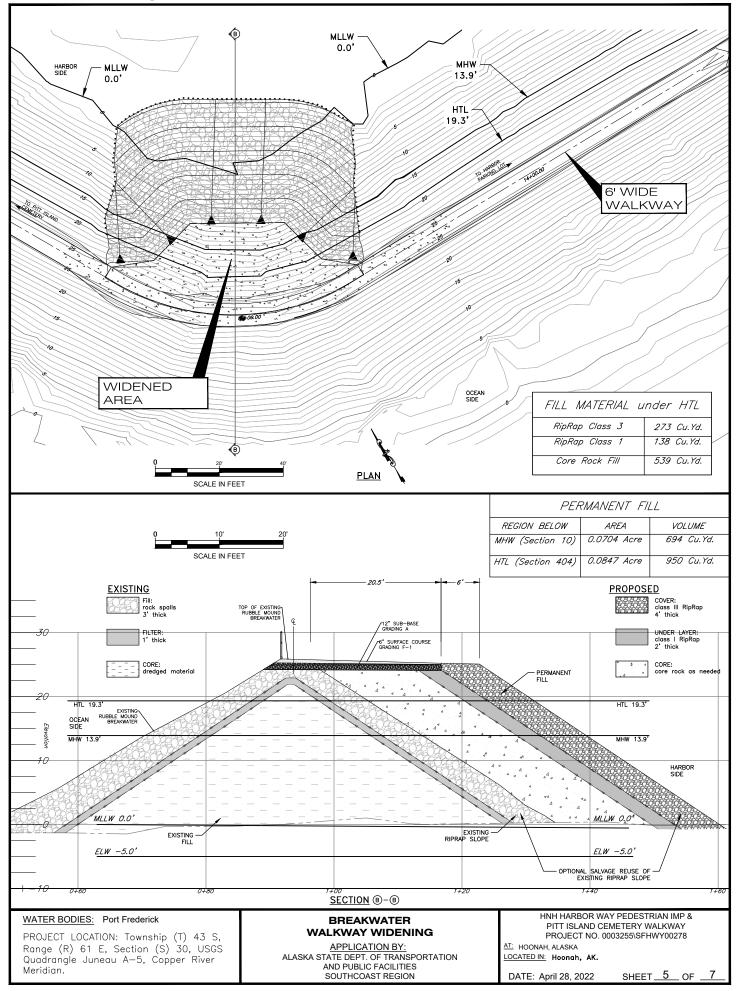
7

DATE: April 28, 2022









Q:\HNH\SFHWY00278\PLANSET\SCOPING\00278_USACE PERMIT.DWG

